Hopkins Road Flyover



Sweetwater Park

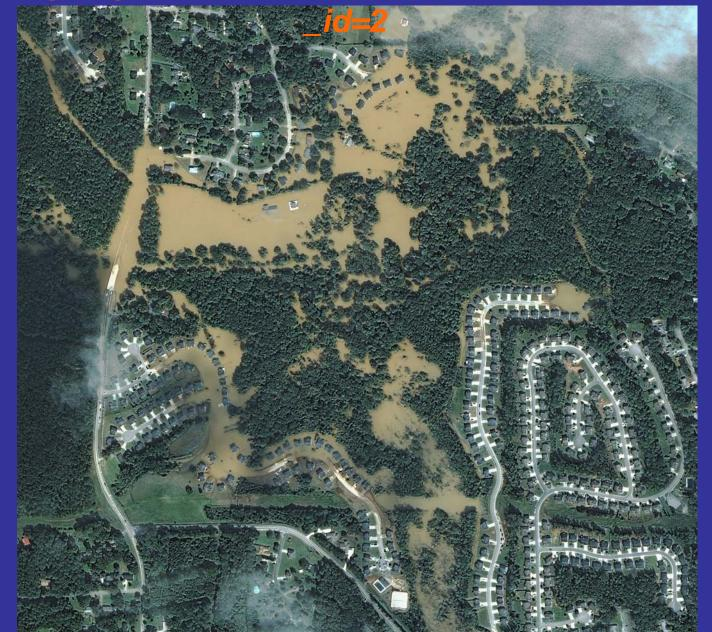









www.digitalglobe.com/index.php/48/Products?product



Pavia Circle




Caraustar Facility



Chastain Meadows Parkway





Austell Powder Springs Road



- The rains returned water levels in the region's two largest reservoirs, Lake Lanier and Allatoona Lake to pre-drought levels:
 - Lake Lanier rose by more than 3-ft to Elevation 1068 by September 25th and returned to full pool in October
 - Allatoona Lake rose to Elevation 853.25 on September 23, more than 13 feet above flood Pool at Elevation 840.

 In Cobb County, the following creeks reached or exceeded the 500-year frequency event:

- Sweetwater Creek
- Noses Creek
- Noonday Creek
- Butler Creek, and
- Powder Springs Creek

- On Sweetwater Creek near Austell...
 - High Water Marks showed peak stage of record at 30.8 ft
 - Previous peak stage recorded 7/11/2005)
 from Hurricane Dennis at 21.87 ft.
 - Peak Flow (31, 500 cfs) was more than double the previously recorded peak flow of record

On the Chattahoochee River, the USGS gage at Vinings recorded...

A Peak Stage of 28.12 feet

Peak Discharge of 40,900 cfs

– Estimated flood Frequency = 100-200 year

- 794 homes flooded in Unincorporated Cobb
 - 497 homes with 100-yr floodplain on all or part of property
 - 297 properties were outside the 100-year floodplain
 - 112 "Substantially Damaged" (SD)
 - FEMA Buyout Grant awarded for 35 SD homes in floodplain
 - 67 SD home outside floodplain were not funded
- 700 + Homes flooded in the City of Austell
- 100 + Homes flooded in City of Powder Springs
 - 16 "Substantially Damaged"